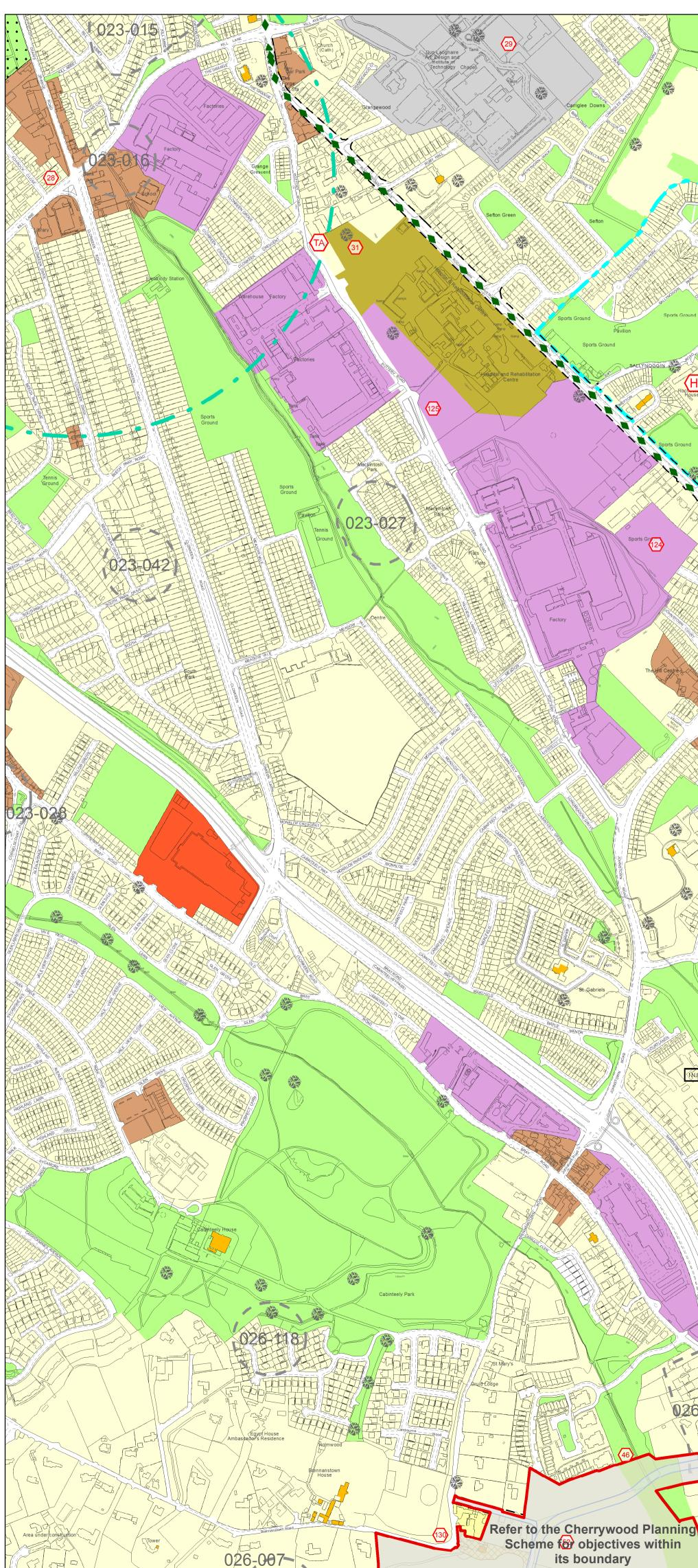
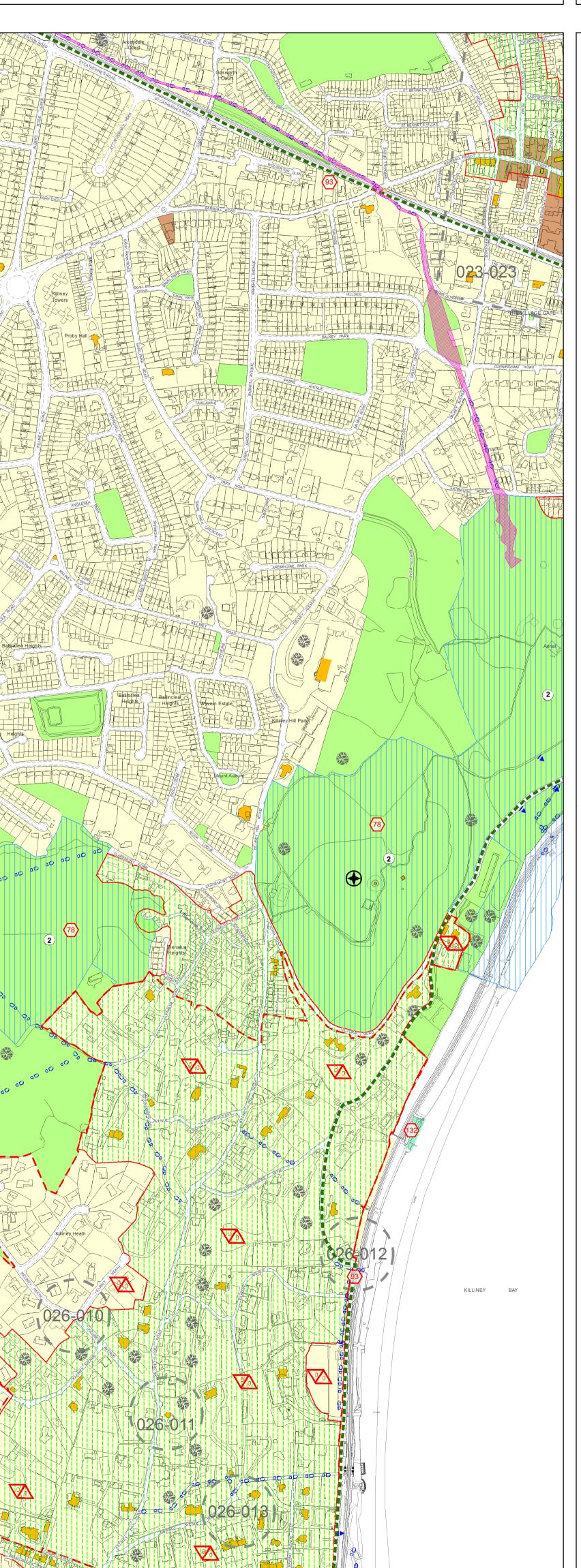


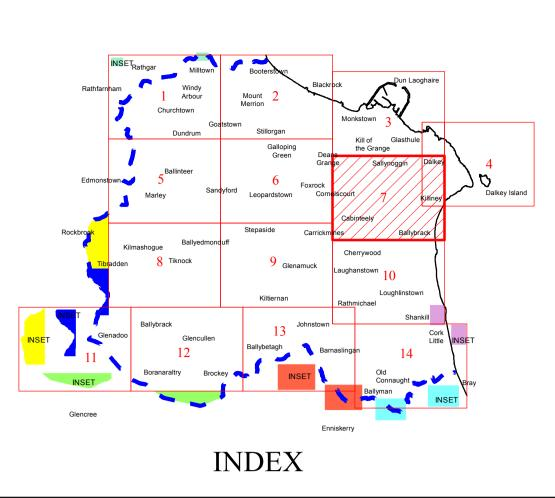
Includes Ordnance Survey Ireland data reproduced under OSi Licence number 2013-2015/CCMA/Dun Laoghaire-Rathdown County Council. Unauthorised reproduction infringes Ordnance Survey Ireland and Government of Ireland copyright. © - Ordnance Survey Ireland, 2016

## COMHAIRLE CHONTAE DHÚN LAOGHAIRE-RÁTH AN DÚIN DÚN LAOGHAIRE-RATHDOWN COUNTY COUNCIL COUNTY DEVELOPMENT PLAN 2016-2022 Adopted March 2016



INS TNST A VEREALE A CHARTER 34





## USE ZONING OBJECTIVES

USE ZONINO	G OBJECTIVE	S		
Objective A	To protect and-or	improve resid	ential amenity.	
Objective A1	To provide for net accordance with a			
Objective A2	To provide for the neighbourhoods a			
Objective B	To protect and im for the developme	prove rural an	nenity and to pro	
Objective DC	To protect, provid district centre fac		nprove mixed-u	ise
Objective E	To provide for eco		opment and emp	oloyme
Objective F	To preserve and p with ancillary act			
Objective G	To protect and im	prove high am	enity areas.	
Objective GB	To protect and endetween urban are	-	n nature of lands	S
Objective LIW	To improve and p industrial wareho		density wareho	ousing
Objective MH	To improve, enco expansion of med			
Objective MIC	To consolidate an use inner core to o development.	d complete the	e development o	of the
Objective MOC	To provide for a r core, but with less on employment as	s retail and res		
Objective MTC	To protect, provid centre facilities.		nprove major t	own
Objective NC	To protect, provid			ıse
Objective OE	neighbourhood ce To provide for off			ent.
Objective TLI	To facilitate, supp of third level educ			nent
Objective W	To provide for wa			bour
	related uses.			
-	eservation			
-	way Proposal			
	ne Extension Bus/Bus Priority R			
	/ay			
	s Route			
the National East	o Sandycove Walky Coast Trail Cycle F res	Route	-	-
	nents and Places (Fo			otentia
Architectural Con	servation Area			
Candidate Archite	ectural Conservation	n Area		
	didate Architectura			
	and cSAC Areas)			
To preserve View				
To preserve Prosp	ects			
To protect and pre	eserve Trees and Wo	oodlands		
No increase in the	number of buildin	gs permissable		
To protect and/or	provide for a Buria	l Ground		
	pted Cherrywood P	-		
	In Framework Plan			
-	il Area Plan			
Boundary of Obje	ctive Area			
Specific Local Ob	jective			
-	modation for the Tr	-		
-	lousing Programme Primary School			
	Post Primary School			
To provide for a F	provide for Institut			
-				
To protect and/or	ent Acceptable in Pr			
To protect and/or Mews Developme				
To protect and/or Mews Developme County Boundary Note: 1. The lines of the F 2. The provisional a only and may be	coad Proposals shown lignment of the S2S/I subject to change.	are diagramma National East Co	tic only and may oast Trail Cycle R	be sub Route is
To protect and/or Mews Developme County Boundary Note: 1. The lines of the F 2. The provisional a only and may be	Coad Proposals shown lignment of the S2S/I	are diagramma National East Co	tic only and may oast Trail Cycle R	be sub Route is

