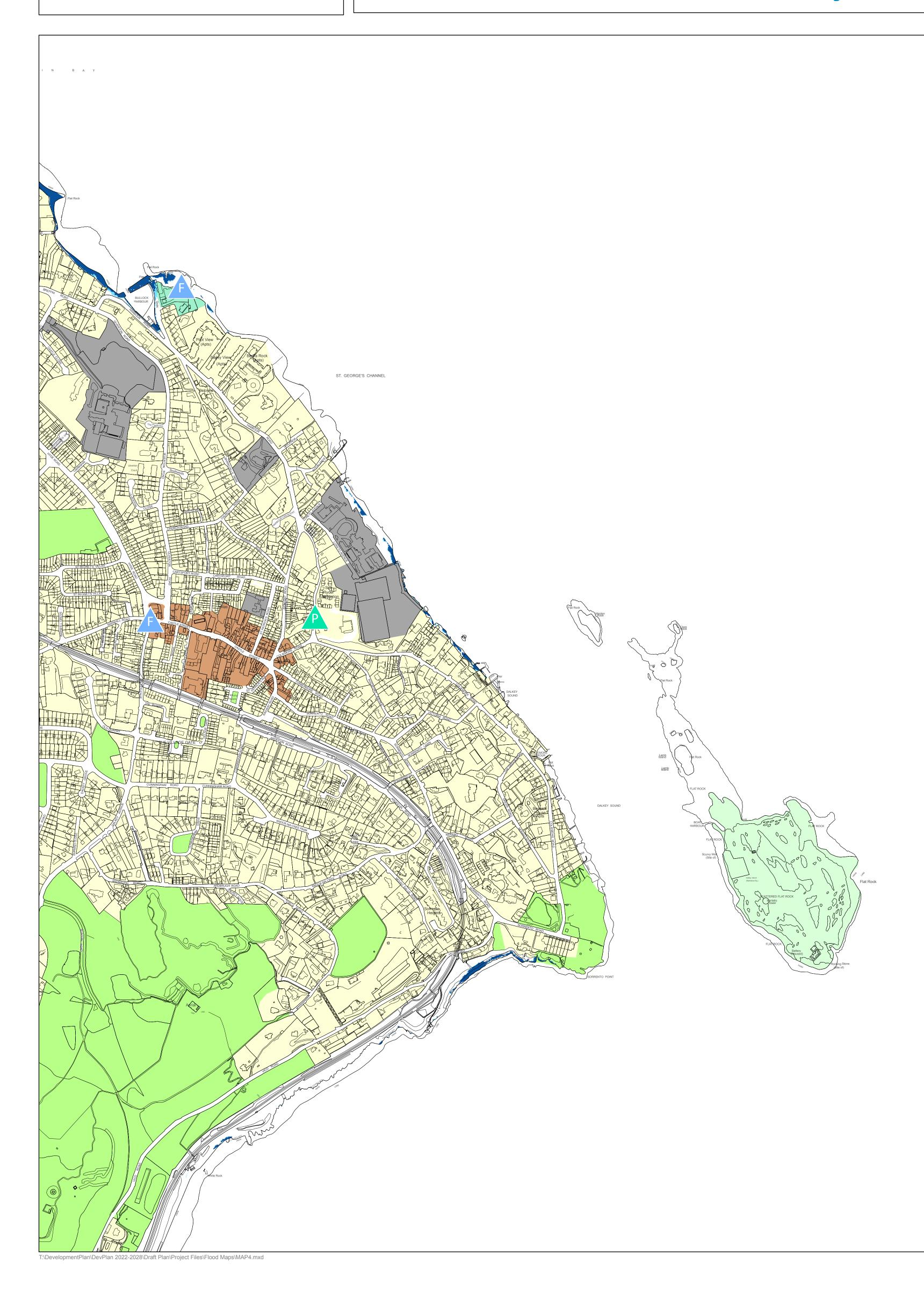
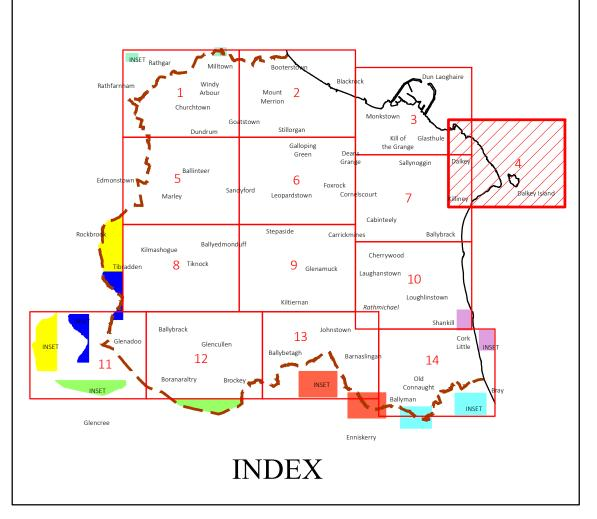


## COMHAIRLE CHONTAE DHÚN LAOGHAIRE-RÁTH AN DÚIN DÚN LAOGHAIRE-RATHDOWN COUNTY COUNCIL COUNTY DEVELOPMENT PLAN 2022-2028 **Draft County Development Plan January 2021** mhairle Contae County



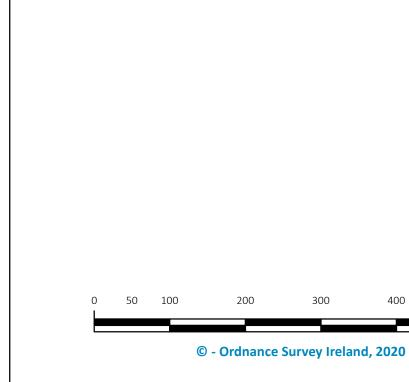




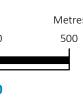


and Use Zoni.	ngs	
Objective A	To provide residential development and/or protect and improve residential amenity.	
Dbjective A1	To provide for new residential communities and Sustainable Neighbourhood Infrastructure in accordance with approved local area plans.	
Objective A2	To provide for the creation of sustainable residential neighbourhoods and preserve and protect residential amenity.	
Objective B	To protect and improve rural amenity and to provide for the development of agriculture.	
Dbjective DC	To protect, provide for and-or improve mixed-use district centre facilities.	
Objective E	To provide for ecomonic development and employment.	
Objective F	To preserve and provide for open space with ancillary active recreational amenities.	
Objective G	To protect and improve high amenity areas.	
Dbjective GB	To protect and enhance the open nature of lands between urban areas.	
Dbjective LIW	To improve and provide for low density warehousing/light industrial warehousing uses	
Dbjective MIC	To consolidate and complete the development of the mixed use inner core to enhance and reinforce sustainable development.	
Dbjective MOC	To provide for a mix of uses which complements the inner core, but with less retail and residential and more emphasis on employment and services.	
Dbjective MTC	To protect, provide for and-or improve major town centre facilities.	
Dbjective NC	To protect, provide for and-or improve mixed-use neighbourhood centre facilities.	
Objective OE	To provide for office and enterprise development.	
Dbjective TLI	To facilitate, support and enhance the development of third level education institutions.	
Objective W	To provide for waterfront development and harbour related uses.	
Objective SNI	To protect, improve and encourage the provision of sustainable neighbourhood infrastructure	
Areas of Flood	Risk Concern	
-luvial - Surface Water		F
Pluvial - Surface V	Water	Р
Pluvial - Foul		Р
lood Zone A		
lood Zone B		
County Boundary		

Boundary of Adopted Cherrywood Planning Scheme



Director of Planning: M Henchy Senior Planner: L McGauran





ЛЛ