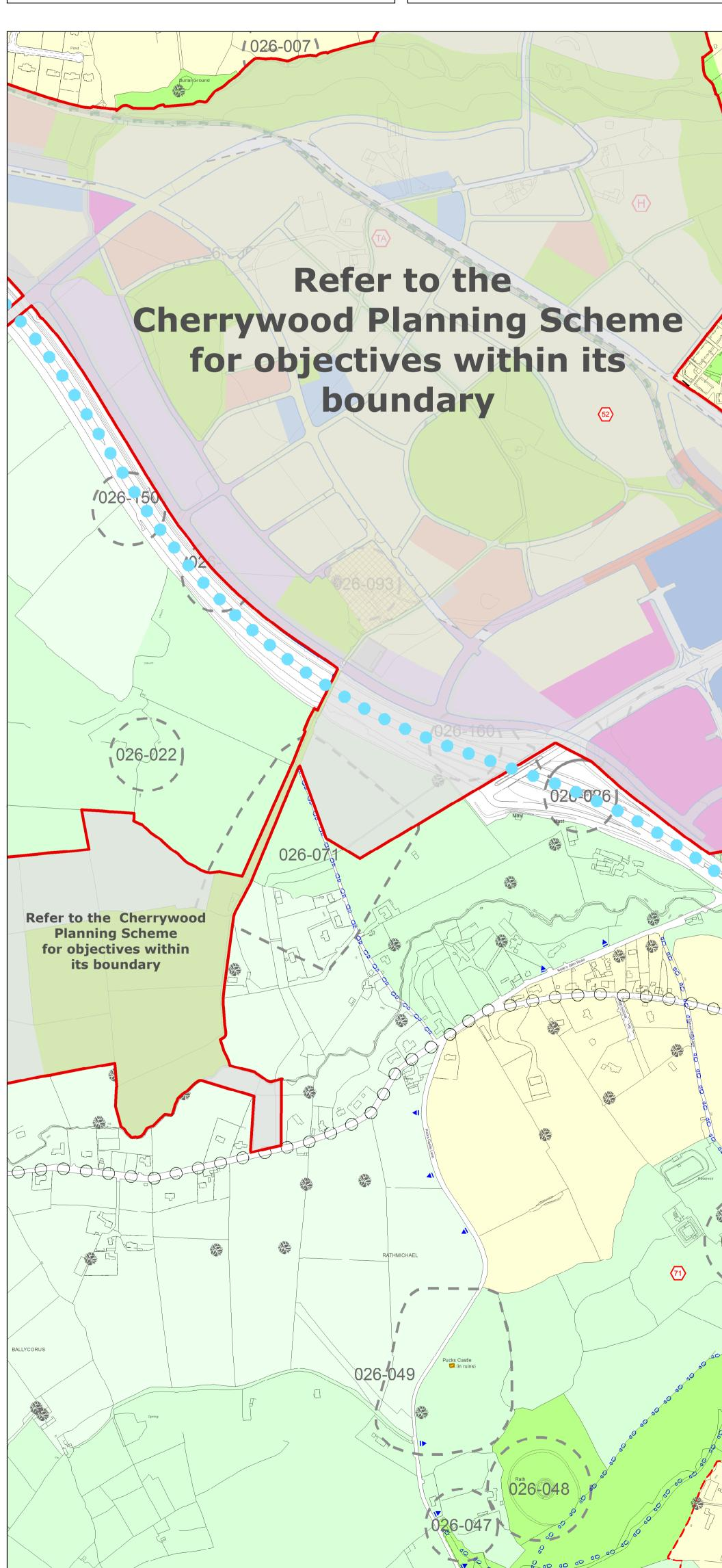
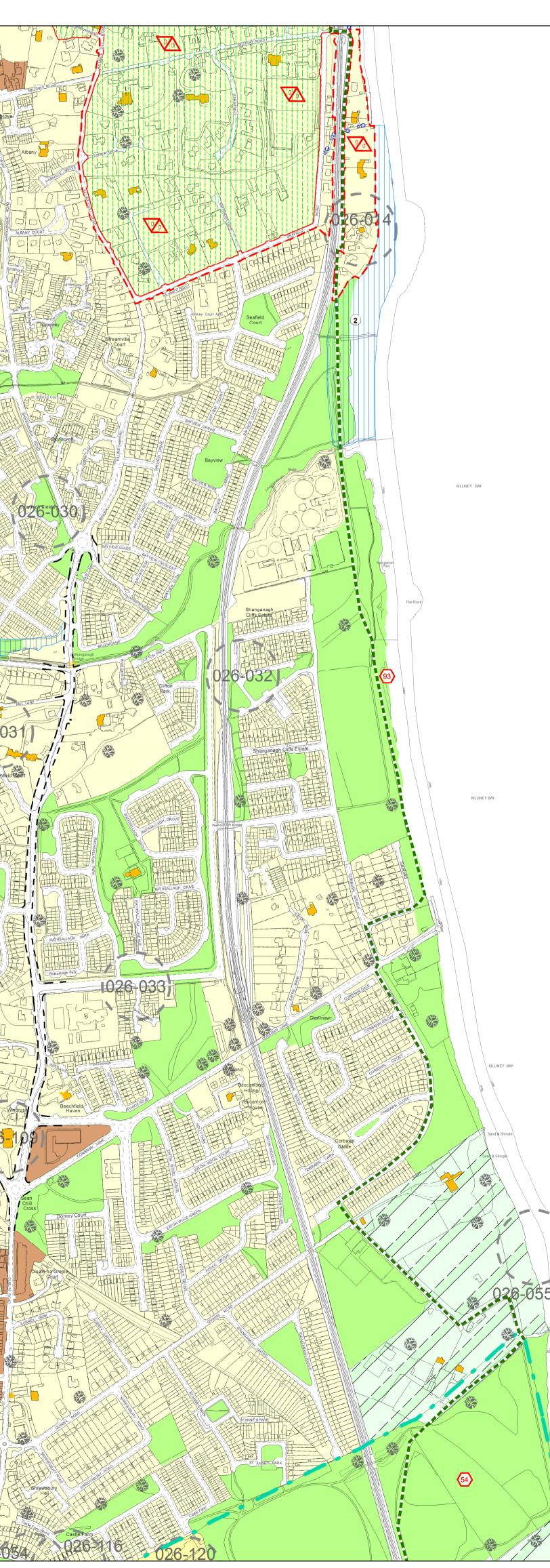


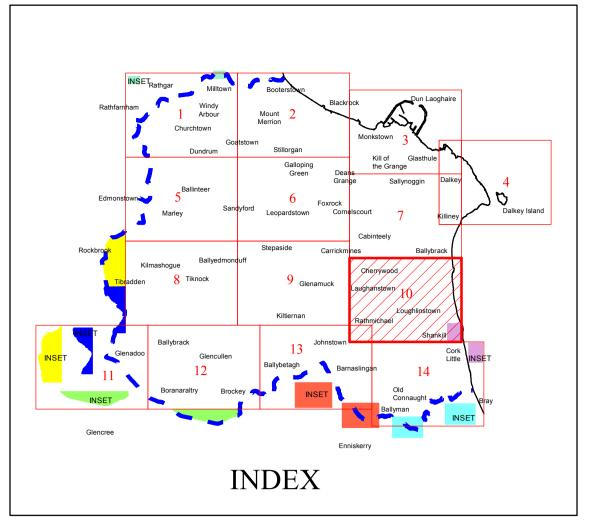
COMHAIRLE CHONTAE DHÚN LAOGHAIRE-RÁTH AN DÚIN DÚN LAOGHAIRE-RATHDOWN COUNTY COUNCIL COUNTY DEVELOPMENT PLAN 2016-2022 Adopted March 2016

Includes Ordnance Survey Ireland data reproduced under OSi Licence number 2013-2015/CCMA/Dun Laoghaire-Rathdown County Council. Unauthorised reproduction infringes Ordnance Survey Ireland and Government of Ireland copyright. © - Ordnance Survey Ireland, 2016



INST MST 🕺 26 0 INST





USE ZONING OBJECTIVES

USE ZONING	G OBJECTIV	ES	
Objective A	To protect and-	or improve resi	dential amo
Objective A1		new residential h approved loca	
Objective A2	To provide for	the creation of s	sustainable
Objective B	To protect and	s and preserve a improve rural and ment of agricult	menity and
Objective DC	To protect, prov district centre f	vide for and-or i	improve m
Objective E		ecomonic devel	opment an
Objective F		l provide for op active recreation	
Objective G	-	improve high ar	
Objective GB	To protect and between urban	enhance the ope areas.	en nature of
Objective LIW	To improve and industrial ware	l provide for lov housing uses	w density v
Objective MH	To improve, en	courage and fac edical/hospital	
Objective MIC	To consolidate use inner core t	and complete the openance and r	ne developr
Objective MOC	core, but with l	a mix of uses w ess retail and re	
Objective MTC		vide for and-or i	improve rr
Objective NC	centre facilities		-
Objective OE	neighbourhood	centre facilities	5.
Objective OE	To facilitate, su	pport and enha	nce the dev
Objective W	of third level ed	ucation institut waterfront deve	tions.
OTHER OBJ 6 Year Road Prop			
6 Year Motorway			
Strategic Road Ro			
Long Term Road	-		
Proposed Luas Li			
Proposed Quality			
Public Right-of-V	Vay		
Recreation Acces			
Wicklow Way			
Proposed Sutton t the National East	Coast Trail Cycle	e Route	
Protected Structu Record of Monur			rchaeologi
Architectural Cor		×	-
Candidate Archite	ectural Conservat	ion Area	
"The Metals" Car			
Natura 2000 (SPA Proposed Natural			
To preserve View			
To preserve Prosp			
To protect and pro	eserve Trees and	Woodlands	
No increase in the	e number of build	ings permissabl	le
To protect and/or	provide for a Bu	rial Ground	
Boundary of Ado		-	
Boundary of Urba			
Boundary of land Boundary of Loca	al Area Plan		
Boundary of Obje			
Specific Local Ol To provide accom		Travelling Con	nmunity
County Council H		_	
To provide for a I			
To provide for a I To protect and/or	-		
Mews Developme	-		
County Boundary	/		
 Note: The lines of the I The provisional a only and may be The boundaries of to change. 	alignment of the S2 subject to change.	S/National East C	Coast Trail C
0 50 100	200	300	400

Director of Planning and Organisational Innovation: M Hencl Senior Planner: D Irvine

